

Water Filling Station and Overhead Standpipe Location Guide

The use of metered portable standpipes is now <u>unauthorised and strictly prohibited</u> other than for the exclusive use of councils and fire brigade services (for fire-fighting purposes). <u>Please Note:</u> The fixed overhead standpipes will continue to operate at Walla and Walbundrie.

Unauthorised access to Greater Hume Council (GHC) hydrants is subject to prosecution and Greater Hume Council will be policing mains in the service area.

For enquiries regarding new applications for Water Filling Stations please contact GHC on 02 6036 0100.

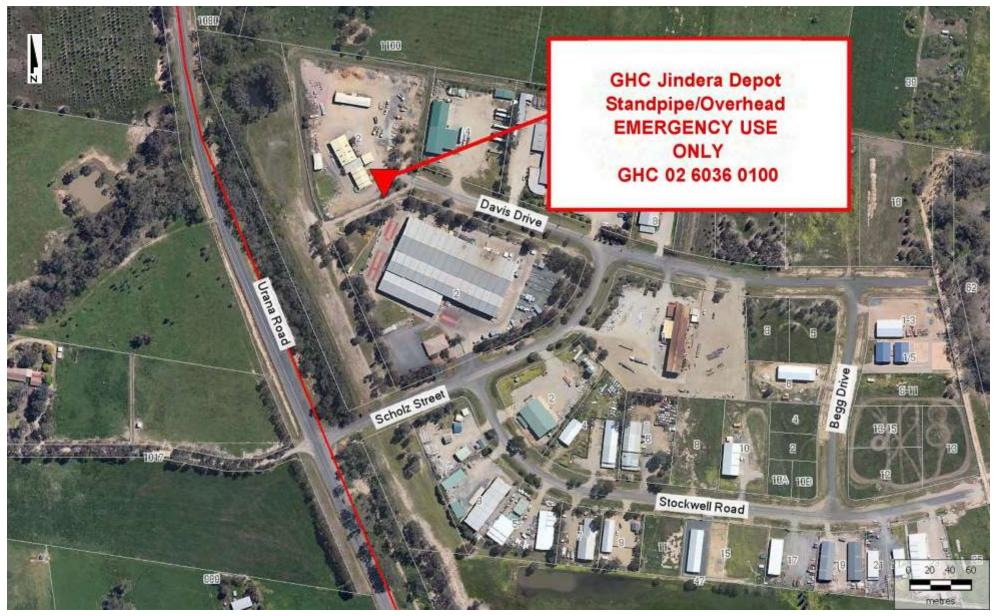
**All Fees and Charges are subject to change on the 30 June.

Locations and Agents for Overhead Standpipes and Water Filling Stations

Currently Available For Public Use	Standpipe/Water Filling Station	Location	Agent	Contact Number	Coordinates	Maps	**Cost/KI
Closed	Overhead Standpipe	Jindera Industrial Estate - 2 Davis Dr	Emergency Use Only	GHC 02 6036 0100	E:-146.8965 S: -35.9703	<u>Map 1</u>	N/A
Open	Overhead Standpipe Filling Station	Jindera – Cnr Walla Walla Jindera Rd & Urana Rd	GHC – Auto Filling Station	GHC 02 6036 0100	E:-146.8840 S: -35.9470	<u>Map 2</u>	\$3.00
Closed	Overhead Standpipe	Glenellen Rd	Emergency Use Only	GHC 02 6036 0100	E:-146.9123 S: -35.8960	<u>Map 3</u>	N/A
Closed	Overhead Standpipe	Gerogery West – Cnr Glenellen Rd & Gerogery West Rd	Emergency Use Only	GHC 02 6036 0100	E:-146.9541 S: -35.8585	Map 4	N/A
Open	Overhead Standpipe Filling Station	Gerogery – Coach Rd	GHC – Auto Filling Station	GHC 02 6036 0100	E:-146.9960 S: -35.8343	<u>Map 5</u>	\$3.00
Open	Overhead Standpipe Filling Station	Culcairn – Gamble St	GHC – Auto Filling Station	GHC 02 6036 0100	E:-147.0382 S: -35.6691	<u>Map 6</u>	\$3.00
Open	Overhead Standpipe Filling Station	Burrumbuttock – Urana Rd – RFS Shed	GHC – Auto Filling Station	GHC 02 6036 0100	E:-146.8056 S: -35.8372	<u>Map 7</u>	\$3.00
Open	Overhead Standpipe Filling Station	Brocklesby – 55-59 Main St	GHC – Auto Filling Station	GHC 02 6036 0100	E:-146.6793 S: -35.8236	<u>Map 8</u>	\$3.00
Open	Overhead Standpipe	Walla Walla – Railway St	Agent – Walla Walla Store & Post Office 85 Commercial St Walla Walla	02 6029 2231	E:-146.9017 S: -35.7637	<u>Map 9</u>	\$3.30
Open	Overhead Standpipe	Walbundrie – Billabong St – RFS Shed	Agent - Walbundrie Hotel	02 6029 9008	E:-146.7224 S: -35.6929	<u>Map 10</u>	\$3.30
Closed	Overhead Standpipe	Woomargama – Murray St	Emergency Use Only	GHC 02 6036 0100	E:-147.2474-S:-35.8331	<u>Map 11</u>	N/A
Open	Water Filling Station – 50mm Camlock Coupling	Henty – Olympic Hwy between Third & Fourth Sts (West Side)	Riverina Water – Auto Filling Station	Riv Water 02 6922 0608	E:-147.0359-S:-35.5228	<u>Map 12</u>	\$3.19
Open	Water Filling Station – 80mm Camlock Coupling	Holbrook – Millswood Rd (West of Bond St)	Riverina Water – Auto Filling Station	Riv Water 02 6922 0608	E:-147.3118-S:-35.7129	<u>Map 13</u>	\$3.19


Greater Hume Council	Owner T: 02 6036 0100	www.greaterhume.nsw.gov.au	
GHC is Custodian for Riverina	www.greaterhume.nsw.gov.au		
Riverina Water	Owner T: 02 6922 0608	www.rwcc.com.au	

Document Name	Version Number	Date of Issue	Review Date
ENG – Water Filling Station and Overhead Standpipe Location Guide	1.0.4	29 June 2018	June 2019



Map 1 - Jindera GHC Depot Standpipe (See photo Page 3)

Location: Jindera Industrial Estate. 2 Davis Drive. Not For Public-Emergency Use Only

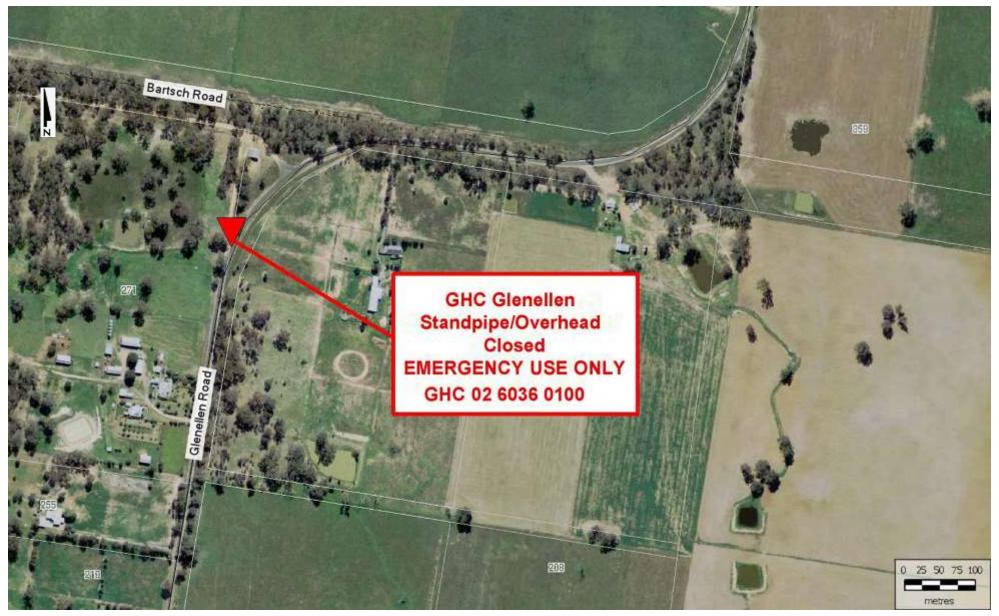




Map 2 - Jindera Auto Filling Station (See photo Page 5)

Location: Corner of Walla Walla Jindera Road and Urana Road. Open

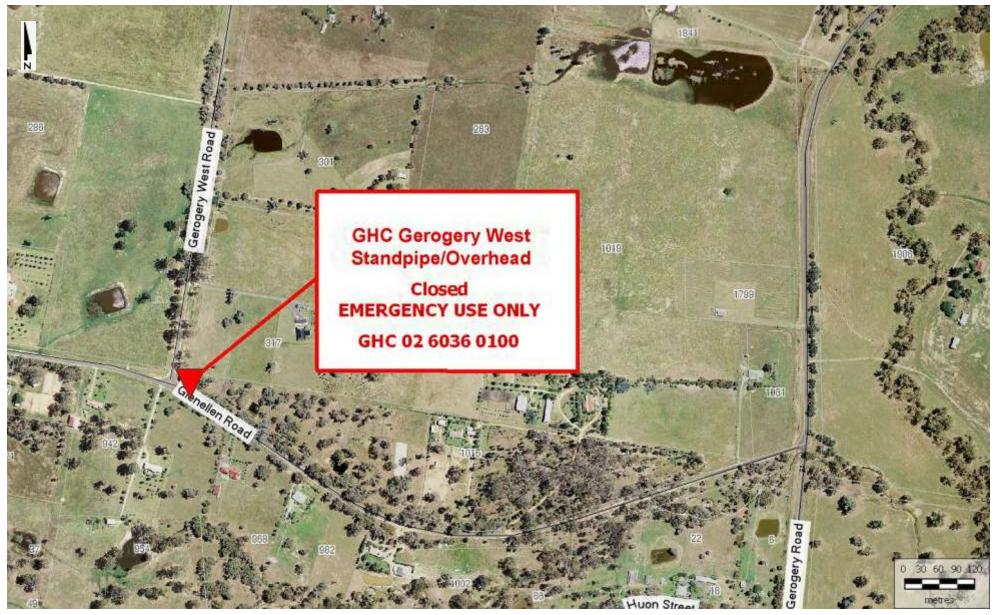




Map 3 - Glenellen Standpipe (See photo Page 7)

Location: Glenellen Road near Rural Fire Service Shed. Not For Public Emergency Use Only





Map 4 - Gerogery West Standpipe (See photo Page 9)

Location: Corner of Glenellen Road and Gerogery West Road Not For Public Emergency Use Only





Map 5 - Gerogery Auto Water Filling Station (See photo Page 11)

Location: Coach Road. Open





Map 6 - Culcairn Auto Water Filling Station (See photo Page 13)

Location: Gamble Street. Open





Map 7 - Burrumbuttock Auto Water Filling Station (See photo Page 15)

Location: Urana Road Rural Fire Service Shed. Open





Map 8 - Brocklesby Auto Water Filling Station (See photo Page 17)


Location: Kywong Howlong Road Between West Street and Elgin Street Open





Map 9 - Walla Walla Standpipe (See photo Page 19)

Location: Railway Street beside Landmark. Open





Map 10 - Walbundrie Standpipe (See photo Page 21)

Walbundrie Standpipe Location: Billabong Street at Rural Fire Service Shed. Agent Paul Beesley Walbundrie Hotel 02 6029 9008 Open





Map 11 - Woomargama Standpipe (See photo Page 23)

Location: Murray Street. Closed/Emergency Use Only

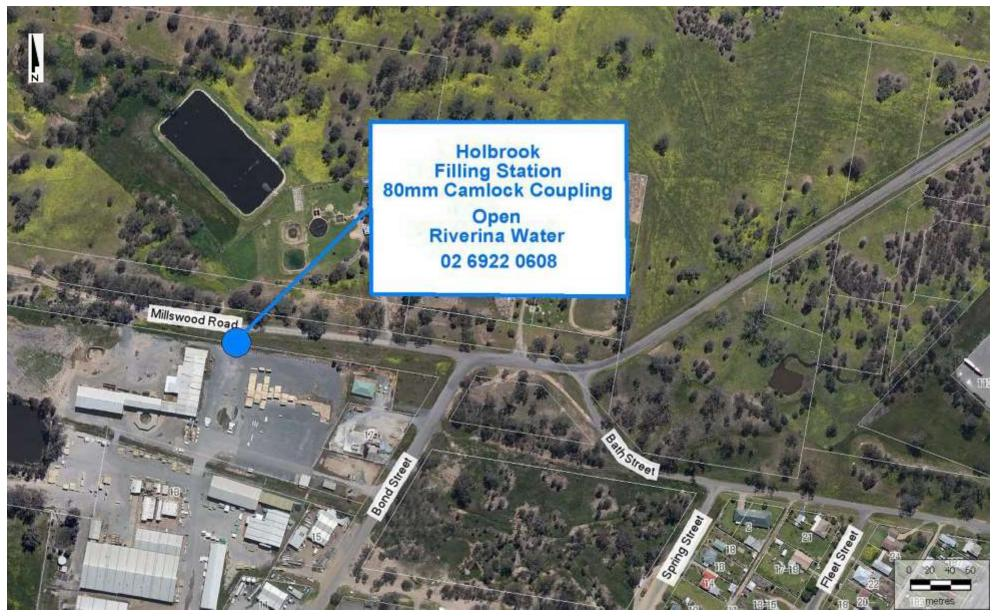




Map 12 - Henty Water Filling Station (See photo Page 25)

50mm Camlock Coupling: Location: between Third and Fourth Street's. Riverina Water 02 6922 0608 **Open**





Map 13 - Holbrook Water Filling Station (See photo Page 27)

80mm Camlock Coupling: Location: Millswood Road West of Bond Street. Riverina Water 02 6922 0608 Open

